

Rec'd via email 10-3-2022 MSG130611

October 3, 2022

Chief, environmental Permits Division MS Dept of Environmental Quality, Office of Pollution Control P.O. Box 2261 Jackson, MS 39225

RE: Hydrostatic Test Notice of Intent Tennessee Gas Pipeline Company, L.L.C. TGP 17022 Pressure Test on 100-2 (MOC 43472) Washington County, Mississippi

To Whom it May Concern:

Tennessee Gas Pipeline Company, L.L.C. (TGP) submits the enclosed Hydrostatic Test Notice of Intent (HTNOI) for the proposed TGP 17022 Pressure Test on 100-2 (MOC 43472) Project (Project). The Project consists of hydrostatic pressure testing approximately 3.100 feet of natural gas pipeline along the existing TGP 100-2 system. Upon completion of the proposed hydrotest, water may be stored in certified clean frac tanks prior to discharge through a hay bale structure (hay bales, silt fencing, and filter fabric).

The following are provided in support of this application:

- Attachment 1 MDEQ HTNOI
- Attachment 2 Project Figures

TGP appreciates your time and assistance with this important project. If you have any questions, please contact me at (713) 420-7822 or Marc Hess@kindermorgan.com

Specialist – Permitting Compliance

Enclosure

Attachment 1
MDEQ HTNOI



HYDROSTATIC TEST NOTICE OF INTENT (HTNOI)

FOR COVERAGE UNDER MISSISSIPPI'S HYDROSTATIC TEST GENERAL PERMIT GENERAL PERMIT MSG13

(Number to be assigned by MDEQ)

INSTRUCTIONS

The Hydrostatic Test Notice of Intent (HTNOI) is for coverage under the Hydrostatic Test General Permit to discharge hydrostatic test water. Applicant must be the owner or operator. The coverage recipient is responsible for compliance with the conditions of the general permit.

Completed HTNOIs should be filed at least thirty (30) days prior to the commencement of regulated activity. <u>Discharge of hydrostatic test</u> water without written notification of coverage is a violation of state law.

If the company seeking coverage is a corporation, a limited liability company, a partnership, or a business trust, attach proof of its registration with the Mississippi Secretary of State and /or its Certificate of Good Standing. This registration or Certificate of Good Standing must be dated within twelve (12) months of the date of the submittal of this coverage form. Coverage will be issued in the company name as it is registered with the Mississippi Secretary of State.

IF REGULATED LAND DISTURBING ACTIVITIES ARE TO OCCUR, LIST ACRES DISTURBED: NOTE: If disturbing five (5) acres or more, a stormwater construction coverage is required.

A USGS quadrangle map or copy is a required submittal. The map shall extend at least one-half of a mile beyond the facility/project property boundary. In the case of linear pipeline projects the map shall extend at least one-half of a mile beyond the pipeline right-of-way. The site location and outfalls must be outlined and labeled. Quad maps can be obtained from the Office of Geology (601-961-5523). If a copy is submitted, provide the name of the quadrangle map that is found in upper right hand corner.

Additional submittals may include the following:

- Labeled site drawing noting the outfall(s) associated with hydrostatic test water discharge(s)
- List of chemical Additives,
- Appropriate Section 404 documentation from U.S. Army Corps of Engineers, or
- Written authorization from the MDEQ, Office of Land and Water, if water withdrawal from surface waters or ground waters is to be used for the testing. For information call the Office of Land and Water at 601/961-5202

ALL REQUESTED INFORMATION MUST BE PROVIDED (Answer "NA" if not applicable)

APPLICANT IS THE:	OWNER	OPERATOR	(Must chec	k one or both)				
	OWN	NER INFORMATION						
OWNER CONTACT NAME &	& POSITION: Gina	a Dorsey; Directo	or, EHS-Pr	oject Permitting				
OWNER EMAIL ADDRESS:								
OWNER COMPANY NAME:	OWNER COMPANY NAME: Tennessee Gas Pipeline Company, L.L.C.							
OWNER STREET (P.O. BOX								
OWNER CITY: Houston	1	S	TATE: TX	77002				
OWNER PHONE # (INCLUD		13-369-8975						

OPERATOR INFORMATION

OPERATOR CONTACT NAME & POSITION:		
OPERATOR EMAIL:		
OPERATOR COMPANY:		
OPERATOR STREET (P.O. BOX):		
OPERATOR CITY:		
OPERATOR PHONE # (INCLUDE AREA CODE):		
FACILITY/PROJECT INFO	ORMATION	
FACILITY/PROJECT NAME: MOC43472 TGP-17022: Pres	ssure Test on 100-2	
PIPELINE, STORAGE TANK OR FLOWLINE BEING TESTED IS		■ USED
IF USED, LIST PRIOR MATERIAL SERVICE OF EQUIPMENT:	Natural Gas	
PHYSICAL SITE ADDRESS (If not available, indicate nearest name		s indicate beginning of project):
STREET: Spraggins Rd and Hwy 82	_{CITY:} Greenvi	lle
COUNTY: Washington	ZIP: 38701	
Facility site tribal land ID (NA if not applicable) NA		
TYPE OF TREATMENT (IF PROVIDED):		
SIC Code 4922 NAICS Code		
certify under penalty of law that this document and all attachments were prepaystem designed to assure that qualified personnel properly gathered and evaluate person or persons who manage the system, or those persons directly responsible he best of my knowledge and belief, true, accurate and complete. I am aware the formation, including the possibility of fines and/or imprisonment for knowing	ated the information subm for gathering the informa hat there are significant ne	itted. Based on my inquiry of the
Signature (Must be signed by operator when different than owner)	9/28/2	022
Gina Dorsey	Date Signed Director FH	S-Project Permitting
Printed Name	Title	
 This application shall be signed according to ACT6, T-17 of the General For a corporation, by a responsible corporate officer. For a partnership, by a general partner. For a sole proprietorship, by the proprietor. For a municipal, state or other public facility, by principal executive 		ranking elected official.
HTNOI forms must be submitted to: Chief, Environmental Perm	its Division	

MS Dept of Environmental Quality, Office of Pollution Control P.O. Box 2261 Jackson, Mississippi 39225

OUTFALL INFORMATION

(To be submitted with HTNOI and Major Modification Forms)

INSTRUCTIONS:

- 1. For each outfall, complete the information in the table below (NOTE: Complete the last column of this form, only if it is being submitted with a Major Modification Form).
- 2. All outfalls must be spotted and labeled on a USGS quadrangle map.

				NEAREST RECEIVING STREAM ²	IVING S	TREAM ²				STA.	STATUS OF		
I IA FI I O	L ATITIDE 1	ONO -			ON MDEQ 303(D)	DEQ (D)	HAS	2,00	EST. TOTAL	다 등	TANK, PIPELINE, FLOWLINE	EXPECTED TEST	INDICATE WHETHER OUTFALL IS NEW OF
NO.	(deg/min/sec)	(deg/min/sec)	FILL WATER	NAME	Yes	+	Yes	. 2	(MIL GAL)	New	Used	(mm/dd/yr)	EXISTING
001	33°17'55.82"N	91° 8'5,35"W	Municipal	Ditch No. 8A		>		>	0.072		×	12/11/22	New
002													
003							<u>-</u>						
004													
900													
900													
007													
800													
600													
010													
011													
012													
												Revis	Revised: 03/15/17

NOTE: To Comply with EPA's NPDES e-Reporting rule, MDEQ has implemented the use of U.S.EPA's NetDMR for the submittal of DMRs. Permittees required to submit DMRs must submit DMRs electronically using NetDMR. A training video and additional info can be found at http://bit.ly/2gao6sW. For additional information about NetDMR, please send an email to netdmrhelp@mdeq.ms.gov or contact Annette Brocks at 601-961-5252

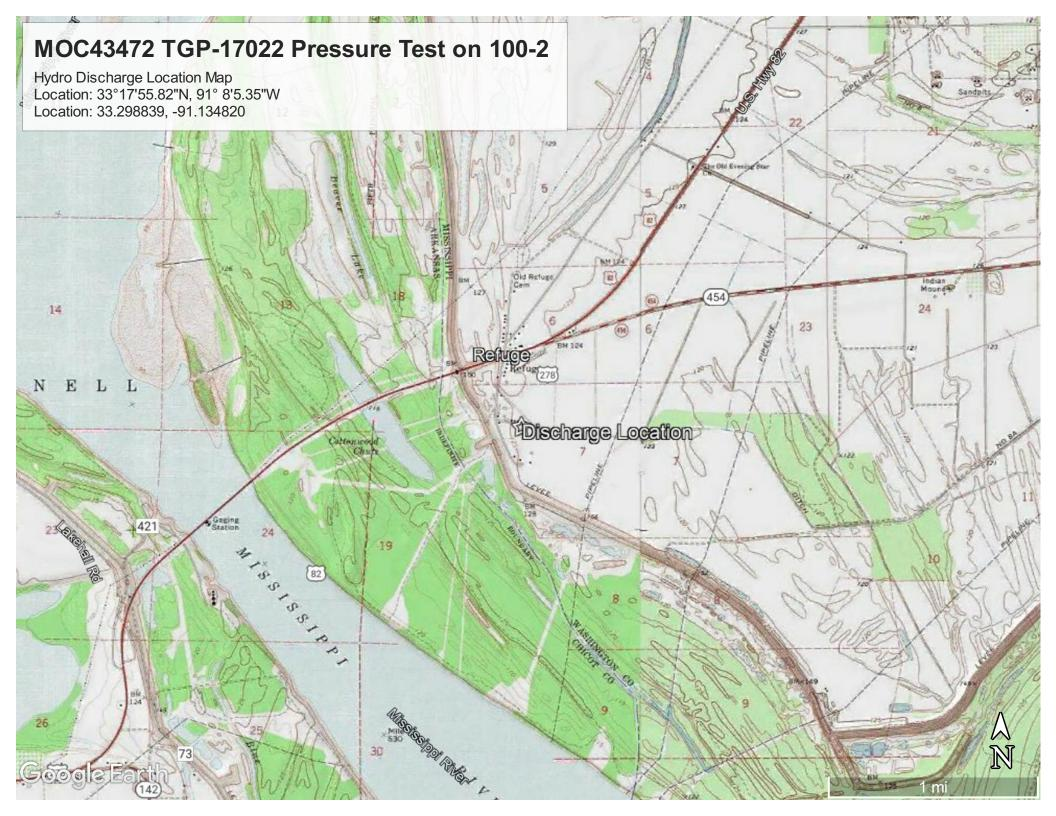
¹ List the latitude and longitude of its location to the nearest 15 seconds.

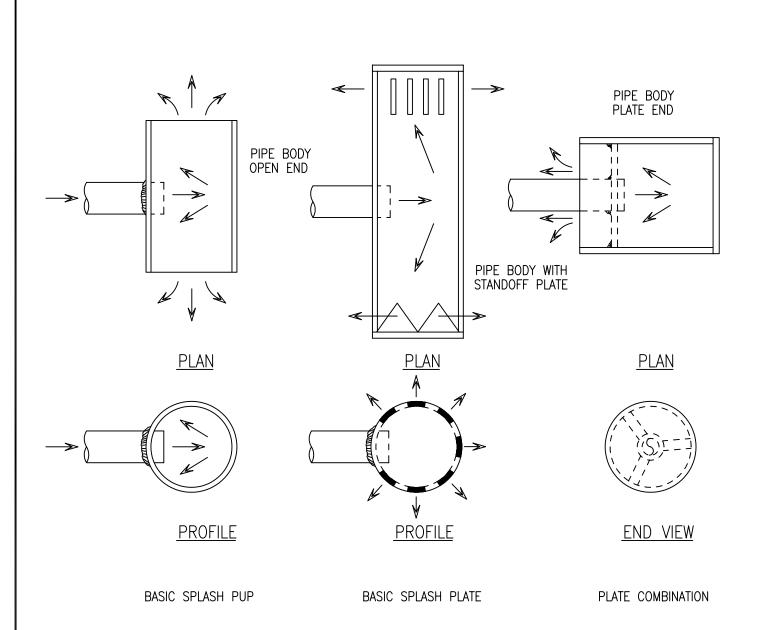
² Name of the nearest named receiving stream as listed on a USGS Quad Map.

³ MDEQ's 303(d) List of Impaired Water Bodies and approved TMDLs can be found at: http://www.deq.state.ms.us/MDEQ.nsf/page/TWB_Total_Maximum_Daily_Load_Section

Attachment 2

Project Figures





NOTES:

- 1. AN ENERGY DISSIPATER SHALL BE UTILIZED WHENEVER WATER DISCHARGE VELOCITIES MAY CAUSE EROSION.
- 2. THE DESIGN AND EFFECTIVENESS OF THE ENERGY DISSIPATER IS THE RESPONSIBILITY OF THE CONSTRUCTION CONTRACTOR.
- 3. ENERGY DISSIPATERS ARE UTILIZED IN CONJUNCTION WITH A DEWATERING STRUCTURE. SEE CST-P-1000-A165.
- 4. GEOTEX FABRIC OR EQUIV. SHALL BE PLACED UNDERNEATH AND AROUND DISAPATOR DEVICE TO MIN. EROSION.

DRAWING DEPICTED IS SUPERSEDED BY WRITTEN STANDARD, SCOPE OF WORK OR LINE LIST.

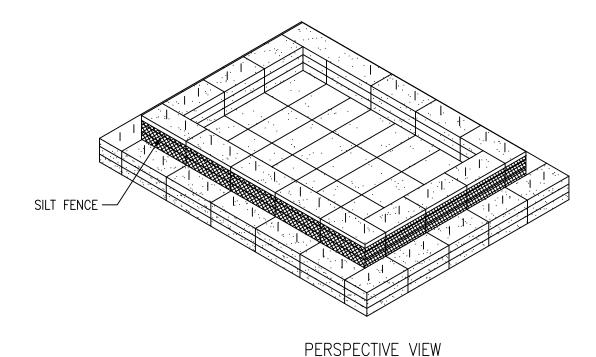
		REVISIONS			
NO.	DATE	DESCRIPTION	BY	снко.	APPR.
1	02/27/04	ISSUED FOR REVIEW	RB	СМ	
2	07/13/04	REVISED PER CLIENT COMMENT	RB	СМ	
3	07/01/05	ENG REWRITE RELEASE	ws		
	, i				

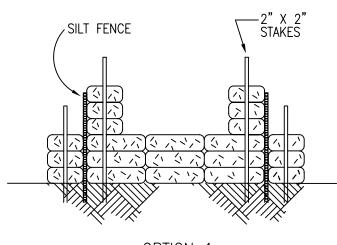
DEVISIONS

KINDERMORGAN

TYPICAL SPLASH PUP FOR TEST WATER DISCHARGE

DATE:	07/01/05		AP	PROVED	BY:
SCALE:	N.T.S.	CST-P-1000-A160)	SH.	1 OF 1

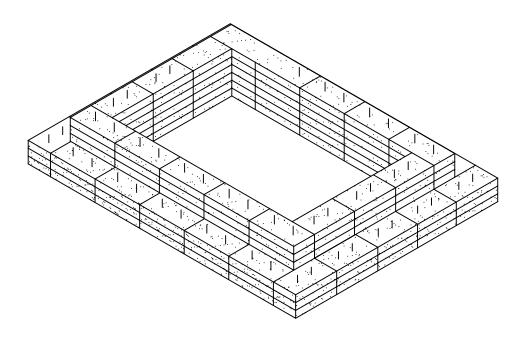




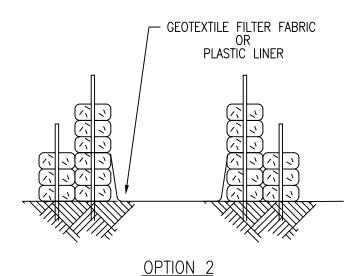
OPTION 1

NOTES:

- 1. INSTALL A STRAW BALE DEWATERING STRUCTURE WHEREVER IT IS NECESSARY AND AS DIRECTED BY THE COMPANY'S INSPECTOR TO PREVENT THE FLOW OF HEAVILY SILT LADEN WATER INTO WATER BODIES OR WETLANDS.
- 2. DISCHARGE SITE SHALL BE WELL VEGETATED AND THE TOPOGRAPHY OF THE SITE SUCH THAT WATER WILL FLOW AWAY FROM ANY WORK AREAS. THE AREA DOWN SLOPE FROM THE DEWATERING SITE MUST BE REASONABLY PLANE OR STABILIZED BY VEGETATION OR OTHER MEANS TO ALLOW THE FILTERED WATER TO CONTINUE AS SHEET FLOW.
- 3. IN AREAS OF HIGHLY ERODIBLE SOILS, LINE ENTIRE STRUCTURE WITH GEOTEXTILE FILTER FABRIC, PLASTIC SHEETING, OR STRAW.
- 4. THE DIMENSIONS OF THE STRUCTURE SHALL BE DETERMINED IN THE FIELD BASED UPON SITE CONDITIONS.
- 5. DISCHARGE RATES SHALL BE SUCH THAT WATER WILL NOT OVERFLOW THE TOP OF THE STRUCTURE.
- 6. INSTALL A SPLASH PUP IF THE DISCHARGE VELOCITY IS EXCESSIVE. (CST-P-1000-A160)



PERSPECTIVE VIEW



DRAWING DEPICTED IS SUPERSEDED BY WRITTEN STANDARD, SCOPE OF WORK OR LINE LIST.

NO.	DATE	DESCRIPTION	BY	CHKD.	APPR.
1	02/26/04	ISSUED FOR REVIEW	RB	СМ	
2	07/13/04	REVISED PER CLIENT COMMENT	RB	СМ	
3	07/01/05	ENG REWRITE RELEASE	WS		

KINDER MORGAN

TYPICAL STRAW BALE DEWATERING STRUCTURE LARGE VOLUME

JOHN	RB	UTIK. DK.	CM	J SUNCE	N.T.S.	07/01/	05
				FILE NO.			
PROJEC	f Engr. / _	PROJECT N	IGR.	CST-	P-10	00-B	170