

### Where vision becomes reality

May 22, 2024

Carrie Barefoot MS Department of Environmental Quality Manager, 401/Stormwater Branch PO Box 2261, Jackson, MS 39225 515 E Amite Street, Jackson, MS 39201 office: (601) 961-5249

Re: Toyota of Meridian 3010 Highway 39 North Meridian, MS

Ms. Barefoot:

Please find enclosed SWPPP, LCNOI, Erosion Control Plan, Erosion Control Details, and will serve letter from the City of Meridian.

Should you have any questions, please don't hesitate to contact me.

Sincerely,

Shelby D. Murray, P.E.

Shelby D. Munay



Mayor

Jimmie Smith Sr. Office: (601) 485-1927 Fax: (601) 485-1911

May 20, 2024

RE:

**City Council** 

GEORGE M. THOMAS Ward 1

Dwyane Davis Ward 2

Joseph Norwood Ward 3

Romande Walker Ward 4

Tyeasha Bell Lindsey Ward 5

COUNCIL CLERK Office: (601) 485-1959 Fax: (601) 485-1913 To whom it may concern:

Toyota Dealership

Wastewater Will Serve Letter

Freshwater Will Serve Letter

3010 Hwy 39 N

The City of Meridian owns and operates a state-approved sanitary sewer treatment facility in Lauderdale County, MS. Also, the City of Meridian owns and operates a state-approved freshwater treatment facility in Lauderdale County, MS. Therefore, the City of Meridian will provide wastewater treatment and freshwater supply to the above-mentioned project at the above referenced property in Meridian, MS.

### City Departments

Chief Administrative Officer

Office: (601) 485-1929 Fax: (601) 485-1911

Community Development

Office: (601) 485-1910 Fax: (601) 484-6813

Finance and Records Office: (601) 485-1946 Fax: (601) 485-1979

Fire Office: (601) 485-1822 Fax: (601) 485-1878

**Public Safety**Office: (601) 484-6890
Fax: (601) 484-6895

Parks and Recreation Office: (601) 485-1802 Fax: (601) 485-1851

Police Office: (601) 485-1841 Fax: (601) 484-6832

**Public Works**Office: (601) 485-1920
Fax: (601) 485-1864

601 23rd Avenue Post Office Box 1430 Meridian, MS 39302-1430 www.meridianms.org David Hodge, P.E.

Sincerely,

Meridian Public Works Director

# STORM WATER POLLUTION PREVENTION PLAN (SWPPP) & LARGE CONSTRUCTION NOTICE OF INTENT (LCNOI)

### **FOR**

Toyota of Meridian 3010 Hwy 39 North Meridian, Lauderdale County, Mississippi 39429

May, 2024

PREPARED BY:



6652 US Highway 98 | Hattiesburg, MS 39402 t 601.261.2609 | f 601.261.5573 | clearpointengineers.com

### **TABLE OF CONTENTS**

SECTION		PAGE NO.			
I.	Introduction	2			
II.	Site Information				
	A. Site Description	2			
	B. Drainage Patterns	2			
	C. Description of Work	2			
	D. Potential Pollution Sources	3			
	E. Non-Storm Water Discharges	3			
	F. Non-Storm Water Solid Materials	3			
III.	<b>Best Management Practices</b>				
	A. General	3			
	B. Vegetative Controls	3			
	C. Structural Controls	4			
	D. Housekeeping Practices	4			
	E. Post Construction Storm Water Management Measures	4			
IV.	Implementation Sequence	5			
V.	Inspections, Maintenance and Reporting				
	A. Inspections	5			
	B. Maintenance	6			
	C. Reporting	6			
	D. Staff Training	6			
VI.	Revisions	6			
	Appendix A – Vegetative Seeding Schedule				
	Appendix B – Large Construction Forms Package				
	Appendix C – U.S.G.S Quadrangle Map and Aerial Map with Pr	roject Location			
	Appendix D - Erosion Control Plans				
	Appendix E - Erosion Control Details				
	Appendix F – Web Soil Survey				

### I. INTRODUCTION

The purpose of the Storm Water Pollution Prevention Plan (SWPPP) is to provide a site specific description of the best management practices to prevent contamination of the storm water with potential pollutants from construction activities related to the proposed project. The storm-water pollution prevention plan has been prepared as required by the Mississippi Department of Environmental Quality in compliance with the application regulations for sites that disturb more than five (5) acres of erosive area.

This SWPPP is to be incorporated into the routine construction activities at the development. The potential sources of pollution have been identified at the site and are described in this plan. Several pollution control measures are specified in the plan to prevent contamination of storm water runoff from those sources. The plan also outlines implementation, inspection, and maintenance requirements. The erosion and sediment control practices should be monitored and the plan revised if the quality of storm water runoff is not satisfactory.

### II. SITE INFORMATION

**A. Site Description:** The site is located at 3010 Highway 39 North in Section 5, T-6-N, R-16-E, Lauderdale County, Mississippi. The site is currently consists of cleared wooded land, and is bordered on the west by Hwy 39 North, to the east by Old Marion Road, to the south by the existing Toyota site, and to the north is an existing business with building and parking.

The site consists of flat terrain sloping in a southeasterly direction away toward Old Marion Road. Slopes range from zero to five percent (0-5%). The property is located in Flood Zones "X", as per Flood Insurance Rate Map (FIRM) Number 28075C0193F, effective date February 3, 2010. Zone "X" is designated on said FIRM as "Areas determined to be outside the 0.2% annual chance floodplain".

- **B. Drainage Patterns:** The middle of site consists of flat terrain (0-5%) with sloping away from the middle of the site. Post-construction storm water runoff generated by the proposed site improvements will be detained in an aboveground storm water detention system before being discharged off-site. Discharge from said site will flow in a southerly direction to Robbins Branch.
- C. Description of Work: Initial earthwork operations will consist of establishment of erosion control measures, followed by completion of on-site grading. Erosion control measures will be implemented to prevent the off-site runoff of sediment from disturbed areas. Phases of construction include site clearing, site grading, installation of storm drainage and utilities, parking lot paving, and building construction. The total disturbed area for the development is estimated at 5.75 acres.

- **D. Potential Pollution Sources:** The most significant potential pollutants are soil particles subject to removal by storm water. Other potential pollutants subject to removal by storm water are spilled fuel and lubricants. Material may also be inadvertently tracked off-site or blown off-site when distributed by hauling equipment.
- **E. Non-Storm Water Discharges:** Potential non-storm water discharges consist of irrigation water and watering of the haul roads to control dust. Due to the permeability of the soil and the arid conditions when this activity is required, no significant impact is anticipated from these sources.
- **F. Non-Storm Water Solid Materials:** The on-site generation of solid materials will be minimal, and its proper disposal will be closely monitored. All solid waste will be taken off-site for proper disposal.

### III. BEST MANAGEMENT PRACTICES AND CONTROLS

A. General: In order to prevent contamination of storm water by the potential pollutants previously discussed, erosion and sediment controls during construction will be designed to prevent and minimize erosion and retain sediment onsite to the extent practical, and to ensure that no significant changes occur in the volume or characteristics of storm water runoff to receiving waters. All erosion and sediment control measures will be properly selected, installed, and maintained in accordance with the manufacturer's specifications and sound engineering practices. These measures shall be installed in accordance with the details provided and located at periodic intervals. All disturbed areas shall be grassed, and existing vegetation on undisturbed areas shall be maintained as long as possible.

The storm water which leaves the site shall meet the non-numeric limitations of being free from the following:

- oil, scum, debris and other floating materials; eroded soils and other materials that will settle out of the storm water to form objectionable deposits in receiving waters;
- suspended solids, turbidity and color levels inconsistent with the receiving waters; and
- chemicals in concentrations what would cause violations of the State Water Quality Criteria in the receiving waters.
- **B. Vegetative Controls:** Existing trees will be preserved where possible. All diversions will be seeded (permanent seeding) immediately after completion of construction. Topsoil will be stockpiled for use in landscaping. Grass-lined waterways will be dressed with a thin layer of topsoil, seeded and mulched immediately after completion of construction. Temporary straw-net liners may be required on steeper ditches and slopes to facilitate vegetative growth. Steeper ditch slopes may require permanent treatment such as solid sod or concrete paving of the inverts to prevent erosion. All 3:1 cut slopes will be

roughened by disking prior to seeding. After rough grading or installation of storm drainage and utilities, all disturbed areas where construction activities have temporarily ceased and will not resume for a period of fourteen (14) days or more, shall be immediately seeded and mulched. After final grading, all disturbed areas will be stabilized immediately after completion of final grading.

See Appendix A for seeding, fertilizing, and mulching rates.

C. Structural Controls: Prior to establishment of permanent vegetation on reclaimed areas, temporary controls will be established and maintained during construction. Where possible, upslope waters shall be diverted around disturbed areas. Intermittent berms and turn-outs shall be used on steep haul roads slopes as a means to minimize longitudinal erosion and to provide drainage relief.

Silt fence and brush barriers shall be placed along the downstream side of excavation areas and to protect the ditches from erosion. Silt fences shall also be installed along the toe of fill slopes and around the perimeter of topsoil stockpiles to prevent off-site sediment runoff. Hay bales and/or wattles shall be used to stabilize slopes and protect ditches from erosion. All cut slopes will be at or below 3:1 grade. Inlet protection (hay bales and/or wattles) will be installed around drainage structures to form a barrier. Rip-rap or flexamat shall be placed at culvert outlets to reduce velocities and minimize erosion. A construction entrance will be placed at a designated location, and any accumulation of mud on vehicle tires will be washed, if needed, during muddy conditions.

- D. Housekeeping Practices: All equipment maintenance and repair will occur done off-site. Trash cans or dumpsters will be placed at convenient locations throughout site. The main trash collection bin will be located for convenient use and pickup by disposal entity. Paints, solvents, fertilizers, or any other potentially toxic materials will not be stored on-site. Portable sanitary facilities will be provided for construction workers during home construction. Concrete truck drivers will be instructed to return any materials to the concrete batch plant and complete final washing procedures at that location.
- E. Post-Construction Storm Water Management Measures: Riprap or flexamat shall be placed at pipe culvert outfalls to minimize erosion. All disturbed areas shall be stabilized with a complete stand of grass. Ditches with excessive slopes shall receive permanent stabilization such as riprap check dams, geosynthetic mats, solid sod or concrete paving. Any sediment basins designated to be converted to detention basins shall be improved and stabilized.

### IV. IMPLEMENTATION SEQUENCE

The owner or prime contractor shall prepare an orderly listing which coordinates the timing of all major land-disturbing activities together with the necessary erosion and sedimentation control measures planned for the project. For the purposes of this project, the Implementation Sequence is described below:

- 1. Construct Temporary Construction Entrance
- 2. Equipment Maintenance and Storage Areas
- 3. Install Silt Fence (down slope of demo area)
- 4. Site Clearing
- 5. Site Grading
- 6. Storm Drainage Installation with Inlet/Outlet Protection
- 7. Plant Temporary Vegetation on Disturbed Areas
- 8. Install Utilities
- 9. Complete Concrete Paving
- 10. Building and Sidewalk Construction
- 11. Fine Grading
- 12. Apply Topsoil to Disturbed Areas and Plant Permanent Vegetation and Ditch Treatment as needed (Sod, Concrete Ditch Paving, Etc.)
- 13. After Site is Stabilized, Remove all Temporary Measures (Silt Fence, Hay Bales, Brush Barriers, Construction Entrance, Etc.)

### V. INSPECTIONS, MAINTENANCE AND REPORTING

- **A. Inspections:** Inspections of the best management practices and other storm water pollution prevention plan requirements shall be performed by the contractor or owner as follows:
  - 1. At least once weekly.
  - 2. After the occurrence of all rain events significant enough to produce a discharge.
  - 3. As often as necessary to insure that appropriate erosion and sediment controls have been properly constructed and maintained.
- **B. Maintenance:** Any deficiencies noted during the inspection process should be repaired or remedied within 24 hours. Remove sediment from structural controls the basin, inlet protection devices and silt fences when accumulated sediment reaches one-third (1/3) to one-half (1/2) of the height of the control

has reach 50 percent capacity. Replace non-functional silt fence. Maintain all vegetated areas to provide proper ground cover; reseed, fertilize and mulch as needed to minimize erosions and sedimentation.

**C. Reporting:** The owner and/or contractor must inspect, as described in above section, and maintain controls and keep all reports on file noting damages or deficiencies and corrective measures, using the form provided in the appendix of this plan. No reports should be submitted to the Mississippi Department of Environmental Quality unless specifically requested. As previously stated, all records, reports, and information resulting from activities required by this plan and your permit should be retained for at least three years from the date of the CNOI, inspection or report.

A rain gauge is recommended to be placed in a central location on the site and used to obtain rainfall amounts. This information will assist with proper completion of the inspection report.

### **D.** T-20 STAFF TRAINING REQUIREMENTS

Each operator, or group of multiple operators, must assemble a "stormwater team" to carry out compliance activities associated with the requirements in this permit. Prior to the commencement of construction activities, the permittee must ensure that the following personnel on the stormwater team understand the requirements of this permit and their specific responsibilities with respect to those requirements: (1) Personnel who are responsible for the design, installation, maintenance, and/or repair of stormwater controls (including pollution prevention controls);

- (2) Personnel responsible for the application and storage of treatment chemicals (if applicable)
- (3) Personnel who are responsible for conducting inspections as required in ACT6, S-5; and
- (4) Personnel who are responsible for taking corrective actions as required in ACT6, S-2.

The permittee is responsible for ensuring that all activities on the site comply with the requirements of this permit. The permittee is not required to provide or document formal training for subcontractors or other outside service providers, but the permittee must ensure that such personnel understand any requirements of this permit that may be affected by the work they are subcontracted to perform.

At a minimum, members of the stormwater team must be trained to understand the following if related to the scope of their job duties (e.g., only personnel responsible for conducting inspections need to understand how to conduct inspections): The permit deadlines associated with installation, maintenance, and removal of stormwater controls and with stabilization; The location of all stormwater controls on the site required by this permit and how they are to be maintained; The proper procedures to follow with respect to the permit's pollution prevention requirements; and When and how to conduct inspections, record applicable findings, and take corrective actions. Each member of the stormwater team must have easy access to an electronic

or paper copy of applicable portions of this permit, the most updated copy of the SWPPP, and other relevant documents or information that must be kept with the SWPPP.

### T-21 STAFF TRAINING DOCUMENTATION

Staff Training conducted to meet the requirements of this ACT shall be documented. Training records shall include employee's name, date of training, brief content/nature of training, and the employee's signature acknowledging training was received. Staff training associated with this permit may be documented on the Employee Training Log that is provided on the MDEQ website at www.mdeq.ms.gov/construction-stormwater/. The permittee may use an alternative form to recordthis information, so long as it includes all of the information on the above referenced form. Employee training documentation shall be maintained on-site with the SWPPP and made available to MDEQ personnel for inspection upon request.

### VI. REVISIONS

The SWPPP will be kept current by the company representative and will be revised as changes in site conditions warrant. The company representative may notify the SWPPP developer for assistance when necessary. Factors that would compel the SWPPP to be modified include:

- Significant inadequacies revealed by routine inspections;
- Changes in identified sources, non-storm water discharges, or non-storm water solid wastes; or
- MDEQ or local agency notification that the plan does not meet one or more of the minimum requirements.
- An increase in the scope of the project outside of the original plan.

APPENDIX A

VEGETATIVE SEEDING RATES FOR EROSION CONTROL

	SPECIES	RATE/ACRE	DATE
*	Pensacola Bahia	40#	Mar. 1 - July 15
			Sept. 1- Nov. 30
	Hulled Common Bermuda	15#	Mar. 1 - July 15
		4.0	Sept. 1 – Nov. 30
	Centipede	4#	Mar. 1 - July 15
**	Browntop Millet	40#	Apr. 1 – Aug. 15
**	Cereal Rye	90#	Nov. 15 – Dec. 15
	Carpet Grass	15#	Mar. 1 - July 15
	Creeping Red Fescue	30#	Sept. 1 - Nov. 30
	Pensacola Bahia	30#	Sept. 1 – Nov. 15
	Un-hulled Common Bermuda	10#	Sept 1 – Oct. 30
	PLUS		
**	Wheat	90#	Sept. 1 – Nov. 30
**	Ryegrass	60#	Sept. 1 – Nov. 30
**	Crimson Clover	25#	Sept. 1 – Nov. 30

<sup>\*</sup> Not For Use In Residential Subdivisions

### **MULCH**

Hay or Wheat Straw	2 tons	After Seeding
<u>FERTILIZER</u>		
*** 13-13-13	600 #	Before Seeding
Lime	2 tons	Before Seeding

A current soil analysis recommendation may be substituted.

Desired pH range = 6.0 - 7.0 for all grasses

### **SEED BED PREPARATION**

Slope all banks to a minimum of 3:1. Flatter if possible

After shaping and smoothing, pulverize soil to depth of 6 inches and harrow. Lime and fertilizer can be incorporated during seed bed preparation.

<sup>\*\*</sup> Temporary Cover to be followed or mixed with a perennial

<sup>\*\*\*</sup> Fertilizer (13-13-13): Use 400# /Ac. on Crimson Clover

# APPENDIX B

**Large Construction Forms Package** 

AI: 86539 MSR109291



Rec'd via email: 05/22/2024

### MISSISSIPPI DEPARTMENT OF ENVIRONMENTAL QUALITY

## LARGE CONSTRUCTION NOTICE OF INTENT (LCNOI) FOR COVERAGE UNDER THE LARGE CONSTRUCTION STORM WATER GENERAL NPDES PERMIT

### **INSTRUCTIONS**

The Large Construction Notice of Intent (LCNOI) is for coverage under the Large Construction General Permit for land disturbing activities of five (5) acres or greater; or for land disturbing activities, which are part of a larger common plan of development or sale that are initially less than five (5) acres but will ultimately disturb five (5) or more acres. Applicant must be the owner or operator. For construction activities, the operator is typically the prime contractor. The owner(s) of the property and the prime contractor associated with regulated construction activity on the property have joint and severable responsibility for compliance with the Large Construction Storm Water General Permit MSR10.

If the company seeking coverage is a corporation, a limited liability company, a partnership, or a business trust, attach proof of its registration with the Mississippi Secretary of State and/or its Certificate of Good Standing. This registration or Certificate of Good Standing must be dated within twelve (12) months of the date of the submittal of this coverage form. Coverage will be issued in the company name as it is registered with the Mississippi Secretary of State.

Completed LCNOIs should be filed at least thirty (30) days prior to the commencement of construction. Discharge of storm water from large construction activities without written notification of coverage is a violation of state law.

### Submittals with this LCNOI must include:

- A site-specific Storm Water Pollution Prevention Plan (SWPPP) developed in accordance with ACT5 of the General Permit
- A detailed site-specific scaled drawing showing the property layout and the features outlined in ACT5 of the General Permit
- A United States Geological Survey (USGS) quadrangle map or photocopy, extending at least one-half mile beyond the facility property boundaries with the site location and outfalls outlined or highlighted. The name of the quadrangle map must be shown on all copies. Quadrangle maps can be obtained from the MDEQ, Office of Geology at 601-961-5523.

### Additional submittals may include the following, if applicable:

- Appropriate Section 404 documentation from U.S. Army Corps of Engineers
- Appropriate documentation concerning future disposal of sanitary sewage and sewage collection system construction
- Appropriate documentation from the MDEQ Office of Land & Water concerning dam construction and low flow requirements
- Approval from County Utility Authority in Hancock, Harrison, Jackson, Pearl River and Stone Counties
- Antidegradation report for disturbance within Waters of the State

ALL QUESTIONS MUST BE ANSWERED (Answer "NA" if the question is not applicable)



(NUMBER TO BE ASSIGNED BY STATE)

APPLICANT IS THE:	<b>✓</b> OWNER	PRIME CONTRA	CTOR	
	OWNER CON	TACT INFORMAT	ION	
OWNER CONTACT PERSON	OWNER CONTACT PERSON: Andrew Gray			
OWNER COMPANY LEGAL I		state/Southern Tire	Mart	
OWNER STREET OR P.O. BO				
OWNER CITY: Columbia		STATE: MS		ZIP: 39429
OWNER PHONE #: (601)4	24-3200	OWNER EMAIL: agra	y@tlwallace or agra	ay@stmtires.com
		NTACT INFORMA	TION	
IF NOI WAS PREPARED BY SO		N THE APPLICANT		
CONTACT PERSON: Shelby		a Engineere DA		
COMPANY LEGAL NAME: C		g Engineers, P.A		
STREET OR P.O. BOX: 6652 CITY: Hattiesburg		MS	304	100
	STA		ZIP:_394	
PHONE # ( ) 601-261-260	9	EMAIL: shelby@cl	earpointengineers.	com
PRIME CONTRACTOR CONTACT INFORMATION				
PRIME CONTRACTOR CONTACT PERSON: Randall Love (TL Wallace Construction)				
PRIME CONTRACTOR COMPANY LEGAL NAME: TL Wallace Construction				
PRIME CONTRACTOR STREET OR P.O. BOX: 4025 HWY 34				
PRIME CONTRACTOR CITY		STATE: M	S	ZIP: 39429
PRIME CONTRACTOR PHON	E #: (601) /36-4525	PRIME CONTRACTO	R EMAIL: riove@tiv	vallace.com
	FACILITY S	ITE INFORMATIO	ON	
FACILITY SITE NAME: Toyo	ota of Meridian			
FACILITY SITE ADDRESS (If the physical address is not available, please indicate the nearest named road. For linear projects indicate the beginning of the project and identify all counties the project traverses.)  STREET: 3010 Highway 39 North				
CITY: Meridian	STATE: MS	COUNTY:	Lauderdale	ZIP: 39301
FACILITY SITE TRIBAL LAN	•	· =		
LATITUDE: 32 degrees 23				seconds
LAT & LONG DATA SOURCE	LAT & LONG DATA SOURCE (GPS (Please GPS Project Entrance/Start Point) or Map Interpolation): Map Interpolation			
TOTAL ACREAGE THAT WII	LL BE DISTURBED 1: 5	D. / O ACTES +/-		

IS THIS PART OF A LARGER COMMON PLAN OF DEVELOPMENT?	YES	NO 🗸
IF YES, NAME OF LARGER COMMON PLAN OF DEVELOPMENT: AND PERMIT COVERAGE NUMBER: MSR10		
ESTIMATED CONSTRUCTION PROJECT START DATE:	2024-08-01 YYYY-MM-DD	
ESTIMATED CONSTRUCTION PROJECT END DATE:	2026-08-01 YYYY-MM-DD	
DESCRIPTION OF CONSTRUCTION ACTIVITY: Construct New Building, Parking Lot and Access Roads		
PROPOSED DESCRIPTION OF PROPERTY USE AFTER CONSTRUCTION HAS BEEN COM  Dealership	IPLETED:	
SIC Code: 5511 NAICS Code 441110		
NEAREST NAMED RECEIVING STREAM: Robbins Branch		
IS RECEIVING STREAM ON MISSISSIPPI'S 303(d) LIST OF IMPAIRED WATER BODIES? (The 303(d) list of impaired waters and TMDL stream segments may be found on MDE(http://www.deq.state.ms.us/MDEQ.nsf/page/TWB_Total_Maximum_Daily_Load_Section)	YES Q's web site:	NO✓
HAS A TMDL BEEN ESTABLISHED FOR THE RECEIVING STREAM SEGMENT?	YES	NO
FOR WHICH POLLUTANT:		
ARE THERE RECREATIONAL STREAMS, PRIVATE/PUBLIC PONDS OR LAKES WITHIN ½ MILE DOWNSTREAM OF PROJECT BOUNDRY THAT MAY BE IMPACTED BY ACTIVITY?	YES THE CONSTR	NO V UCTION
EXISTING DATA DESCRIBING THE SOIL (for linear projects please describe in SWPPP):  Sweatman-Urban land complex		
WILL FLOCCULANTS BE USED TO TREAT TURBIDITY IN STORM WATER?	YES	NO
IF YES, INDICATE THE TYPE OF FLOCCULANT.  ANIONIC POLYACRYLIMI OTHER	DE (PAM)	
IF YES, DOES THE SWPPP DESCRIBE THE METHOD OF INTRODUCTION, THE LOCATION AND THE LOCATION OF WHERE FLOCCULATED MATERIAL WILL SETTLE?	ON OF INTROD	UCTION
IS A SDS SHEET INCLUDED FOR THE FLOCCULATE?	YES	NO
WILL THERE BE A 50 FT BUFFER BETWEEN THE PROJECT DISTURBANCE AND THE W STATE?	ATERS OF TH	ENC
IF NOT, PROVIDE EQUIVALENT CONTROL MEASURES IN THE SWPPP.		

<sup>&</sup>lt;sup>1</sup>Acreage for subdivision development includes areas disturbed by construction of roads, utilities and drainage. Additionally, a housesite of at least 10,000 ft<sup>2</sup> per lot (entire lot, if smaller) shall be included in calculating acreage disturbed.

# DOCUMENTATION OF COMPLIANCE WITH OTHER REGULATIONS/REQUIREMENTS COVERAGE UNDER THIS PERMIT WILL NOT BE GRANTED UNTIL ALL OTHER REQUIRED MDEQ PERMITS AND APPROVALS ARE SATISFACTORILY ADDRESSED

YO Y ON YOUR TORK A THE CONTROL OF T
IS LCNOI FOR A FACILITY THAT WILL REQUIRE OTHER PERMITS?  YES NO
IF YES, CHECK ALL THAT APPLY: AIR HAZARDOUS WASTE PRETREATMENT
WATER STATE OPERATING INDIVIDUAL NPDES OTHER:
IS THE PROJECT REROUTING, FILLING OR CROSSING A WATER CONVEYANCE  OF ANY KIND? (If yes, contact the U.S. Army Corps of Engineers' Regulatory Branch for permitting requirements.)
IF THE PROJECT REQUIRES A CORPS OF ENGINEER SECTION 404 PERMIT, PROVIDE APPROPRIATE DOCUMENTATION THAT:
-The project has been approved by individual permit, or -The work will be covered by a nationwide permit and NO NOTIFICATION to the Corps is required, or -The work will be covered by a nationwide or general permit and NOTIFICATION to the Corps is required
IS THE PROJECT REROUTING, FILLING OR CROSSING A STATE WATER CONVEYANCE YES OF ANY KIND? (If yes, please provide an antidegradation report.)
IS A LAKE REQUIRING THE CONSTRUCTION OF A DAM BEING PROPOSED?  (If yes, provide appropriate approval documentation from MDEQ Office of Land and Water, Dam Safety.)
IF THE PROJECT IS A SUBDIVISION OR A COMMERCIAL DEVELOPMENT, HOW WILL SANITARY SEWAGE BE DISPOSED? Check one of the following and attach the pertinent documents.
Existing Municipal or Commercial System. Please attach plans and specifications for the collection system and the associated "Information Regarding Proposed Wastewater Projects" form or approval from County Utility Authority in Hancock, Harrison, Jackson, Pearl River and Stone Counties. If the plans and specifications can not be provided at the time of LCNOI submittal, MDEQ will accept written acknowledgement from official(s) responsible for wastewater collection and treatment that the flows generated from the proposed project can and will be transported and treated properly. The letter must include the estimated flow.
Collection and Treatment System will be Constructed. Please attach a copy of the cover of the NPDES discharge permit from MDEQ or indicate the date the application was submitted to MDEQ (Date:
Individual Onsite Wastewater Disposal Systems for Subdivisions Less than 35 Lots. Please attach a copy of the Letter of General Acceptance from the Mississippi State Department of Health or certification from a registered professional engineer that the platted lots should support individual onsite wastewater disposal systems.
Individual Onsite Wastewater Disposal Systems for Subdivisions Greater than 35 Lots. A determination of the feasibility of installing a central sewage collection and treatment system must be made by MDEQ. A copy of the response from MDEQ concerning the feasibility study must be attached. If a central collection and wastewater system is not feasible, then please attach a copy of the Letter of General Acceptance from the State Department of Health or certification from a registered professional engineer that the platted lots should support individual onsite wastewater disposal systems.
INDICATE ANY LOCAL STORM WATER ORDINANCE (I.E. MS4)WITH WHICH THE PROJECT MUST COMPLY:
N .

I certify under penalty of law that this document and all attachments were prepared under my direction or supervision in accordance with a system designed to assure that qualified personnel properly gathered and evaluated the information submitted. Based on my inquiry of the person or persons who manage the system, or those persons directly responsible for gathering the information, the information submitted is, to the best of my knowledge and belief, true, accurate and complete. I am aware that there are significant penalties for submitting false information, including the possibility of fine and imprisonment for knowing violations.

Signature of Applicant1 (owner or prime contractor)

5.3.24

**Date Signed** 

# Randall Love

Printed Name<sup>1</sup>

License Holder (GC)

Title

<sup>1</sup>This application shall be signed as follows:

- For a corporation, by a responsible corporate officer.
- For a partnership, by a general partner.

For a sole proprietorship, by the proprietor.

For a municipal, state or other public facility, by principal executive officer, mayor, or ranking elected official

Please submit the LCNOI form to:

Chief, Environmental Permits Division

MS Department of Environmental Quality, Office of Pollution Control

P.O. Box 2261

Jackson, Mississippi 39225

**Electronically:** 

https://www.mdeq.ms.gov/construction-stormwater/

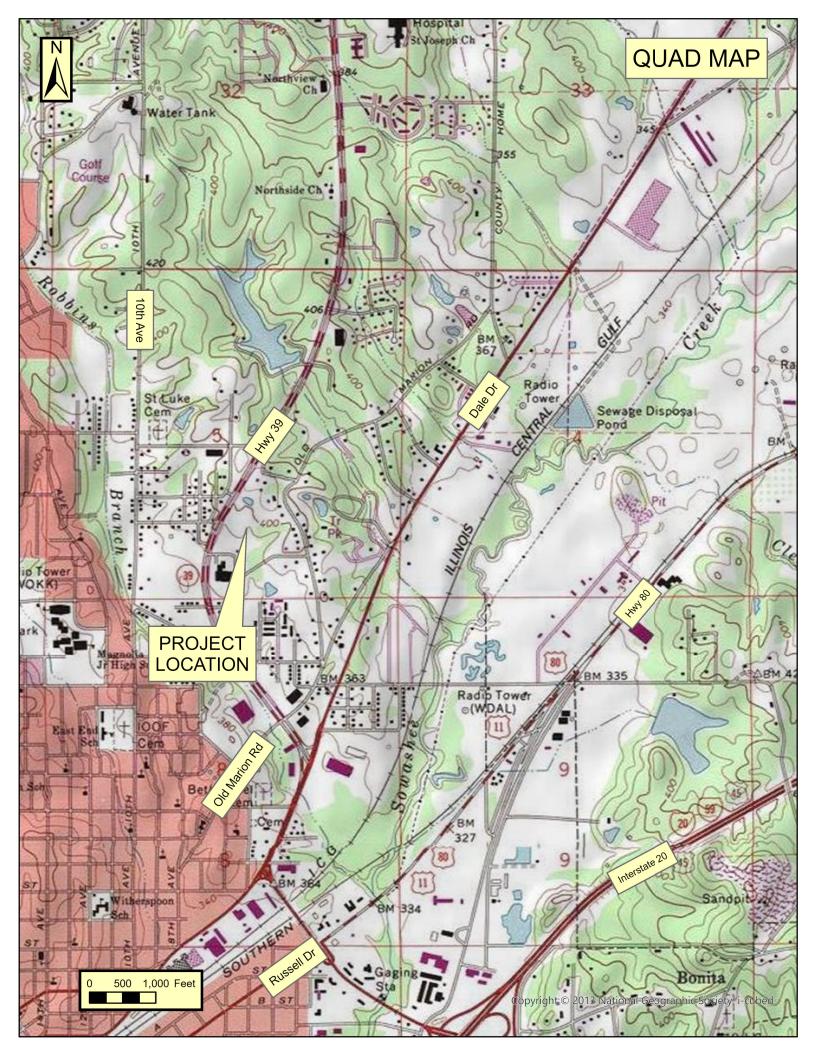
Revised 3/23/22

# **APPENDIX C**

U.S.G.S. Quadrangle and Aerial Map

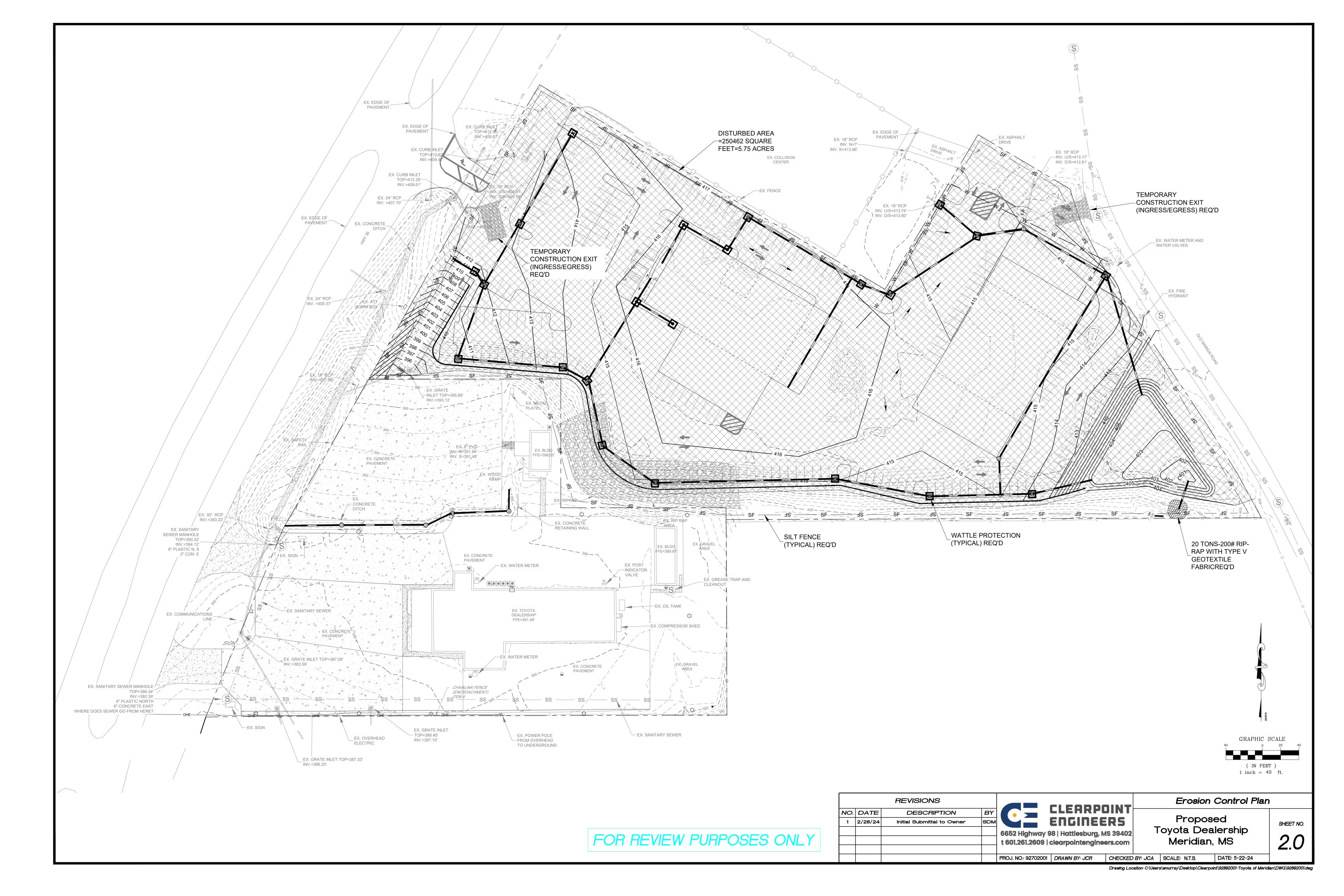
(With Project Location)





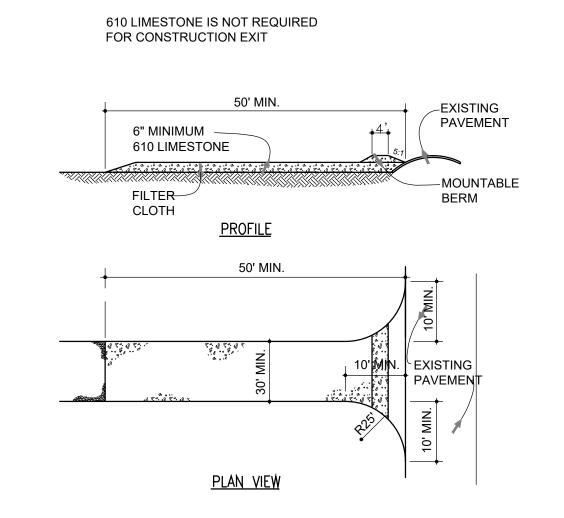
# APPENDIX D

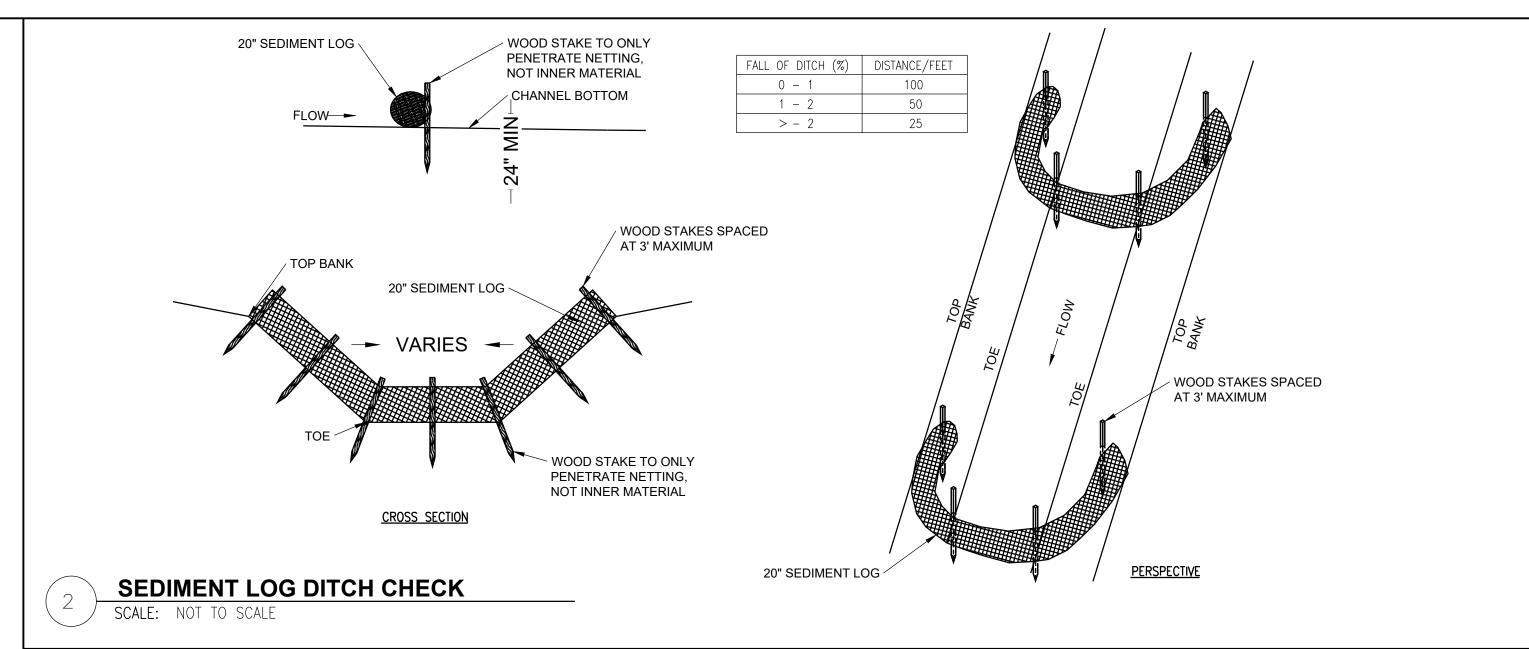
# **Erosion Control Plans**



# APPENDIX E

# **Erosion Control Details**



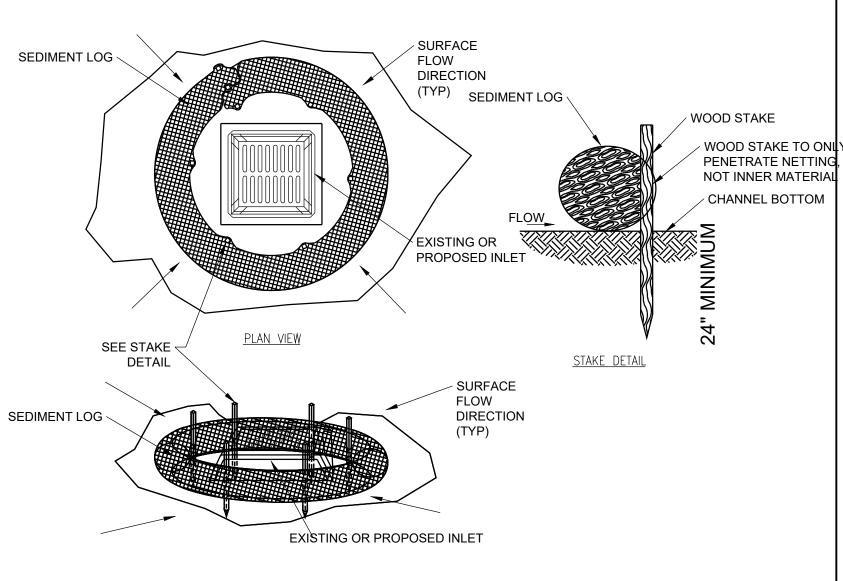


STABILIZED CONSTRUCTION EXIT

- 1. STONE SIZE USE #2 STONE, OR RECLAIMED OR RECYCLED CONCRETE EQUIVALENT
- 2. LENGTH AS REQUIRED, BUT NOT LESS THAN 50 FEET.
- 3. DEPTH NOT LESS THAN SIX (6) INCHES.
- WIDTH THIRTY (30) FOOT MINIMUM, BUT NOT LESS THAN THE FULL WIDTH AT POINTS WHERE INGRESS OR EGRESS OCCURS.
- 5. FILTER CLOTH WILL BE PLACED OVER THE ENTIRE AREA PRIOR TO PLACING OF
- SURFACE WATER ALL SURFACE WATER FLOWING OR DIVERTED TOWARD CON-STRUCTION ENTRANCES SHALL BE PIPED ACROSS THE ENTRANCE. IF PIPING IS IMPRACTICAL, A MOUNTABLE BERM WITH 5:1 SLOPES WILL BE PERMITTED.
- MAINTENANCE THE ENTRANCE SHALL BE MAINTAINED IN A CONDITION WHICH WILL PREVENT TRACKING OR FLOWING OF SEDIMENT ONTO PUBLIC RIGHTS-OF-WAY. THIS MAY REQUIRE PERIODIC TOP DRESSING WITH ADDITIONAL STONE AS CONDITIONS DEMAND AND REPAIR AND/OR CLEAN OUT OF ANY MEASURES USED TO TRAP SEDIMENT. ALL SEDIMENT SPILLED, DROPPED, WASHED OR TRACKED ONTO PUBLIC RIGHT-OF-WAY MUST BE REMOVED IMMEDIATELY.
- WASHING WHEELS SHALL BE CLEANED TO REMOVE SEDIMENT PRIOR TO ENTRANCI ONTO PUBLIC RIGHTS-OF-WAY. WHEN WASHING IS REQUIRED, IT SHALL BE DONE ON AN AREA STABILIZED WITH STONE AND WHICH DRAINS INTO AN APPROVED SEDIMENT TRAPPING DEVICE.
- PERIODIC INSPECTION AND NEEDED MAINTENANCE SHALL BE PROVIDED AFTER EACH

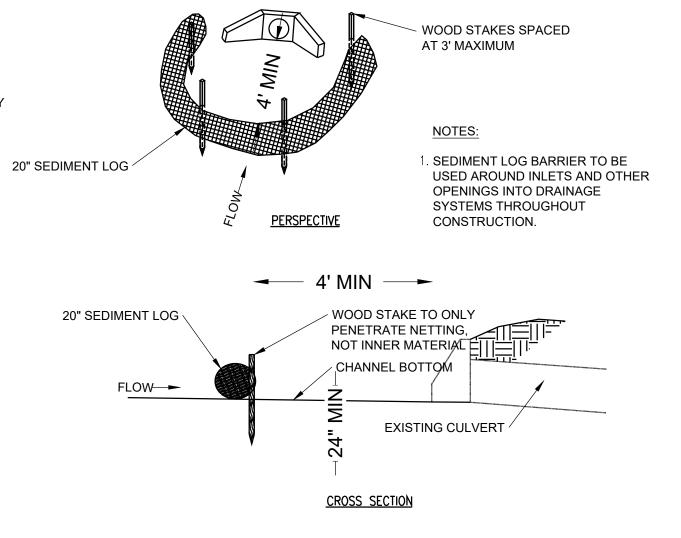
**EROSION CONTROL NOTES** 

SCALE: NOT TO SCALE



SEDIMENT LOG INLET PROTECTION

SCALE: NOT TO SCALE



SEDIMENT LOG CULVERT SEDIMENT BARRIER SCALE: NOT TO SCALE

# **TEMPORARY CONSTRUCTION EXIT**

SCALE: NOT TO SCALE

- 1. ALL NEWLY CUT AND/OR FILLED AREAS LACKING ADEQUATE VEGETATION SHALL BE SEEDED, FERTILIZED, MULCHED AND/OR SODDED AS REQUIRED TO EFFECTIVELY PREVENT SOIL EROSION.
- 2. SILT FENCES AND HAY BALES SHALL BE USED AS SHOWN AND AS DIRECTED BY THE ENGINEER TO CONTROL SOIL EROSION.
- 3. THE CONTRACTOR SHALL PROVIDE AND MAINTAIN EROSION CONTROL DURING CONSTRUCTION BY THE PLACEMENT OF SILT FENCES AND/OR HAY BALES WHERE NECESSARY TO PREVENT DOWNSTREAM SILTATION OF ANY DITCHES, PIPES, DRAINAGE STRUCTURES, OR ADJACENT PROPERTIES. THE CONTRACTOR SHALL PROVIDE ANY ADDITIONAL EROSION CONTROL AS NEEDED OR AS DIRECTED BY THE ENGINEER.
- 4. THE CONTRACTOR IS RESPONSIBLE FOR COMPLYING TO THE STATE OF MISSISSIPPI DEPARTMENT OF ENVIRONMENTAL QUALITY (MDEQ) OFFICE OF POLLUTION CONTROL (OPC) STORM WATER CONSTRUCTION GENERAL PERMIT FOR ALL EROSION CONTROL DURING CONSTRUCTION ACTIVITIES.
- THE CONTRACTOR IS RESPONSIBLE FOR MAINTAINING EROSION CONTROL DEVICES AND REPORTING ANY MAINTENANCE AS REQUIRED BY THE STATE OF MISSISSIPPI DEPARTMENT OF ENVIRONMENTAL QUALITY (MDEQ) OFFICE OF POLLUTION CONTROL (OPC) STORM WATER CONSTRUCTION GENERAL PERMIT DURING CONSTRUCTION ACTIVITIES.
- PROVISIONS SHALL BE MADE TO PROTECT DOWNSTREAM WATERCOURSES (I.E., STORM SEWER SYSTEMS, DITCHES, WETLANDS, ETC.) FROM SEDIMENT RUNOFF DEVELOPED FROM THE CONSTRUCTION PROCESS. PROVISIONS INCLUDE, BUT ARE NOT LIMITED TO, STRUCTURAL CONTROLS SUCH AS SILT FENCING, GEOTEXTILE FABRIC PROTECTION OF STORM SEWERS, HAY BALES, DIKES AND SANDBAG BERMS; AND/OR VEGETATION CONTROLS SUCH AS SEEDING OR EXISTING VEGETATIVE BUFFER STRIPS (MINIMUM 25 FEET WIDE).
- PRIOR TO START OF CONSTRUCTION, CONTRACTOR SHALL INSTALL EROSION AND SEDIMENTATION CONTROLS AT LOCATIONS SHOWN ON PLANS.

- CONTRACTOR SHALL PERFORM DAILY STREET CLEANING ON ROADS AND STREETS ADJACENT TO THE PROJECT WHICH ARE USED AS
- 9. LOCATE FUEL/MATERIAL STORAGE AREAS AWAY FROM STORMWATER CONVEYANCE SYSTEMS. USE A MINIMUM 60 MIL
- 10. CONTRACTOR WILL ADVISE OWNER IMMEDIATELY, VERBALLY, AND IN WRITING, OF ANY FUEL SPILLS ONTO THE

- 13. CONTRACTOR SHALL INSPECT ALL STRUCTURAL CONTROLS WITHIN 24 HOURS AFTER ANY STORM EVENT THAT MEETS OR EXCEEDS 0.5 INCHES OF RAINFALL IN A 24 HOUR PERIOD. DURING PROLONGED RAINFALL EVENTS, CONTRACTOR SHALL INSPECT STRUCTURAL CONTROLS ON A DAILY BASIS. AT A MINIMUM, STRUCTURAL CONTROLS SHOULD BE INSPECTED ONCE EVERY 14 CALENDAR DAYS. A QUALIFIED REPRESENTATIVE OF THE CONTRACTOR, AS APPROVED BY THE OWNER, SHALL PROVIDE THESE INSPECTIONS. SHOULD CONTROLS BECOME INEFFECTIVE, NECESSARY REPAIRS SHALL BE PERFORMED TO RETURN THE INTEGRITY OF THE STRUCTURAL
- 14. CONTRACTOR SHALL MAINTAIN, REPAIR AND/OR REPLACE DAMAGED EROSION AND SEDIMENTATION CONTROL SYSTEMS
- 15. CONTRACTOR WILL PROVIDE PROTECTED STORAGE AREAS FOR CHEMICALS, PAINTS, SOLVENTS, FERTILIZERS AND OTHER
- 16. EQUIPMENT STAGING AREA TO BE DESIGNATED BY CONTRACTOR AND APPROVED BY OWNER PRIOR TO CONSTRUCTION.
- AND SEDIMENTATION CONTROL SYSTEMS BEFORE RELIEVING CONTRACTOR OF HIS MAINTENANCE RESPONSIBILITIES.
- 18. CONTRACTOR SHALL SOLID SOD DISTURBED AREAS IMMEDIATELY AFTER REACHING FINAL GRADE.

ACCESS ROUTES FOR CONSTRUCTION TRAFFIC IF DIRT AND MUD IS NOT ADEQUATELY REMOVED FROM VEHICLES AT THE

STABILIZED CONSTRUCTION EXITS.

POLYETHYLENE LINER UNDER ABOVE GROUND STORAGE TANKS. USE 2 FOOT HIGH BERMS AROUND FUEL STORAGE AREAS.

PROJECT/CONSTRUCTION AREA AND THE ACTIONS TAKEN TO REMEDY THE PROBLEM.

11. CONTRACTOR IS RESPONSIBLE FOR COMPLYING WITH ALL ENVIRONMENTAL LAWS

12. CONTRACTOR IS RESPONSIBLE FOR DISPOSING OF FUELS, MATERIALS AND CONTAMINATED EXCAVATIONS IN A LEGALLY APPROVED

CONTROLS. REMOVE ALL SEDIMENT IF IT ACCUMULATES TO 1/3 THE HEIGHT OF THE SILT FENCE.

THROUGHOUT THE DURATION OF THE CONTRACT, NO SEPARATE PAY.

- 17. AT COMPLETION OF THE CONTRACT, OWNER AND/OR OWNER'S REPRESENTATIVE WITH THE CONTRACTOR SHALL EXAMINE EROSION

REVISIONS NO. DATE DESCRIPTION ENGINEERS 1 2/28/24 Initial Submittal to Owner 6652 Highway 98 | Hattiesburg, MS 39402 t 601.261.2609 | clearpointengineers.com

CONSTRUCTION NOTES FOR FABRICATED SILT FENCE

4. LOCATE POSTS DOWNSLOPE OF FABRIC FOR FENCE SUPPORT.

INDICATED ON EROSION CONTROL PLANS AS "SF\_\_\_\_\_\_"SF\_\_\_

COMPACTED FILL OVER TOE

OF FABRIC BURIED MIN. 8" DEEP & 4" WIDE (PLOWED

OR TRENCHED)

24" AT TOP AND MID-SECTION.

BY (6) INCHES AND FOLDED.

DEVELOP IN THE SILT FENCE.

**WOVEN WIRE FENCE** 

WITH FILTER CLOTH OVER

POSTS: STEEL EITHER "T" OR "U" TYPE POSTS: LOCATED MAXIMUM 6' O. C.

(14 1/2 GA. MIN.-MAX. 6" MESH SPACING)-

WOVEN WIRE FENCE TO BE FASTENED SECURELY TO FENCE POSTS WITH WIRE TIES OR

3. WHEN TWO SECTIONS OF FILTER CLOTH ADJOIN EACH OTHER THEY SHALL BE OVERLAPPED

MAINTENANCE SHALL BE PERFORMED AS NEEDED AND MATERIAL REMOVED WHEN "BULGES"

FENCE: PER LOCAL REQUIREMENTS OR WOVEN WIRE, 14 GA. 6" MAX. MESH OPENING

WIRE BACKING NOT REQUIRED ON SILT FENCE.

- MATERIAL PER LOCAL REQUIREMENTS

RECOMMENDED: WOVEN WIRE FENCE

60" MINIMUM FENCE POSTS,

SILT FENCE EROSION PROTECTION

- DRIVEN MINIMUM 24" INTO GROUND

(MIN. 14 GAUGE, MAX. 6" MESH SPACING)

-HEIGHT OF FILTER = 36" MIN.

- 60" MIN. FENCE POST

FILTER CLOTH: FILTER X. MIRAFI 100X. STABI-LINKA T140N OR APPROVED EQUAL.

PREFABRICATED UNIT: GEOFAB, ENVIROFENCE, OR APPROVED EQUAL.

2. FILTER CLOTH TO BE FASTENED SECURELY TO SILT FENCE WITH TIES SPACED EVERY

Erosion Control Details Proposed Toyota Dealership

Meridian, MS

3.0

SHEET NO.

FOR REVIEW PURPOSES ONLY

# APPENDIX F

Web Soil Survey



### MAP LEGEND

â

00

Δ

Water Features

Transportation

---

Background

Spoil Area

Stony Spot

Wet Spot

Other

Rails

**US Routes** 

Major Roads

Local Roads

Very Stony Spot

Special Line Features

Streams and Canals

Interstate Highways

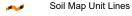
Aerial Photography

### Area of Interest (AOI)

Area of Interest (AOI)

### Soils

Soil Map Unit Polygons



Soil Map Unit Points

### Special Point Features

Blowout

Borrow Pit

Clay Spot

Closed Depression

Gravel Pit

Gravelly Spot

Landfill

Lava Flow

▲ Marsh or swamp

Mine or Quarry

Miscellaneous Water

Perennial Water

→ Saline Spot

Sandy Spot

Severely Eroded Spot

Sinkhole

Slide or Slip

Sodic Spot

### MAP INFORMATION

The soil surveys that comprise your AOI were mapped at 1:20.000.

Warning: Soil Map may not be valid at this scale.

Enlargement of maps beyond the scale of mapping can cause misunderstanding of the detail of mapping and accuracy of soil line placement. The maps do not show the small areas of contrasting soils that could have been shown at a more detailed scale

Please rely on the bar scale on each map sheet for map measurements.

Source of Map: Natural Resources Conservation Service Web Soil Survey URL:

Coordinate System: Web Mercator (EPSG:3857)

Maps from the Web Soil Survey are based on the Web Mercator projection, which preserves direction and shape but distorts distance and area. A projection that preserves area, such as the Albers equal-area conic projection, should be used if more accurate calculations of distance or area are required.

This product is generated from the USDA-NRCS certified data as of the version date(s) listed below.

Soil Survey Area: Lauderdale County, Mississippi Survey Area Data: Version 18, Sep 9, 2023

Soil map units are labeled (as space allows) for map scales 1:50,000 or larger.

Date(s) aerial images were photographed: Jan 3, 2021—May 8, 2021

The orthophoto or other base map on which the soil lines were compiled and digitized probably differs from the background imagery displayed on these maps. As a result, some minor shifting of map unit boundaries may be evident.

# **Map Unit Legend**

		_	
Map Unit Symbol	Map Unit Name	Acres in AOI	Percent of AOI
SuD	Sweatman-Urban land complex, 5 to 15 percent slopes, severely eroded	5.2	100.0%
Totals for Area of Interest		5.2	100.0%